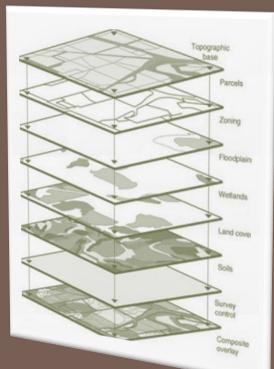
Mylar \rightarrow GIS Conversion Project

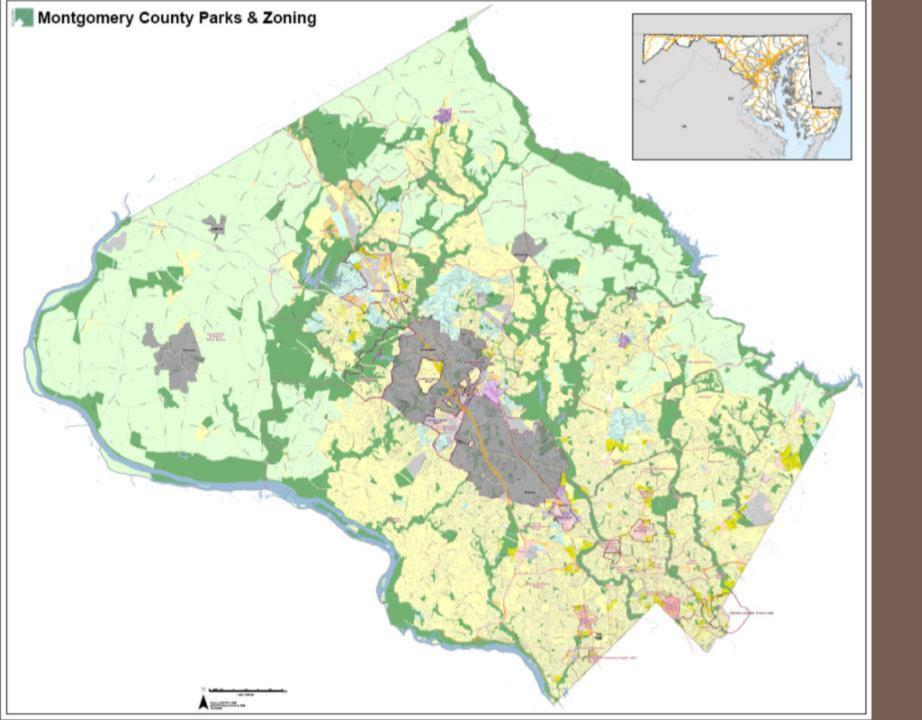
Date: 10.21.2009 Presented by: Renee M. Miller, AICP (<u>renee.miller@montgomeryplanning.org</u>) Presented to: Zoning Advisory Panel

N• C S S Мhу GIS shows relationships between physical spaces

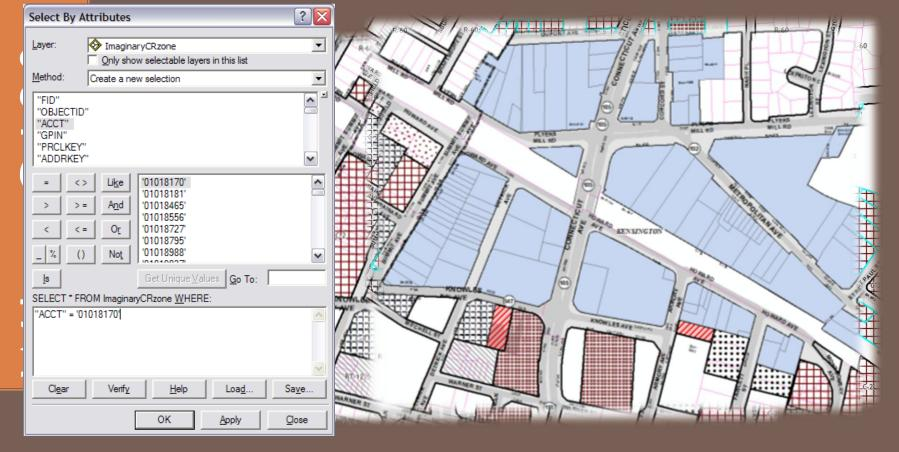
GIS ties data to "real locations" on a map

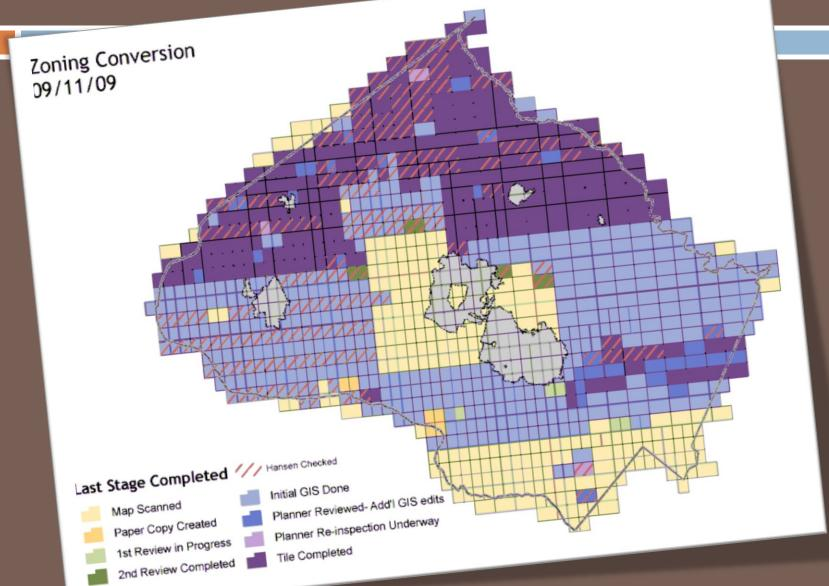
GIS shows patterns or distribution
GIS allows the public to see what or where a feature (their house) in its relationship to other locations (e.g., zoning)



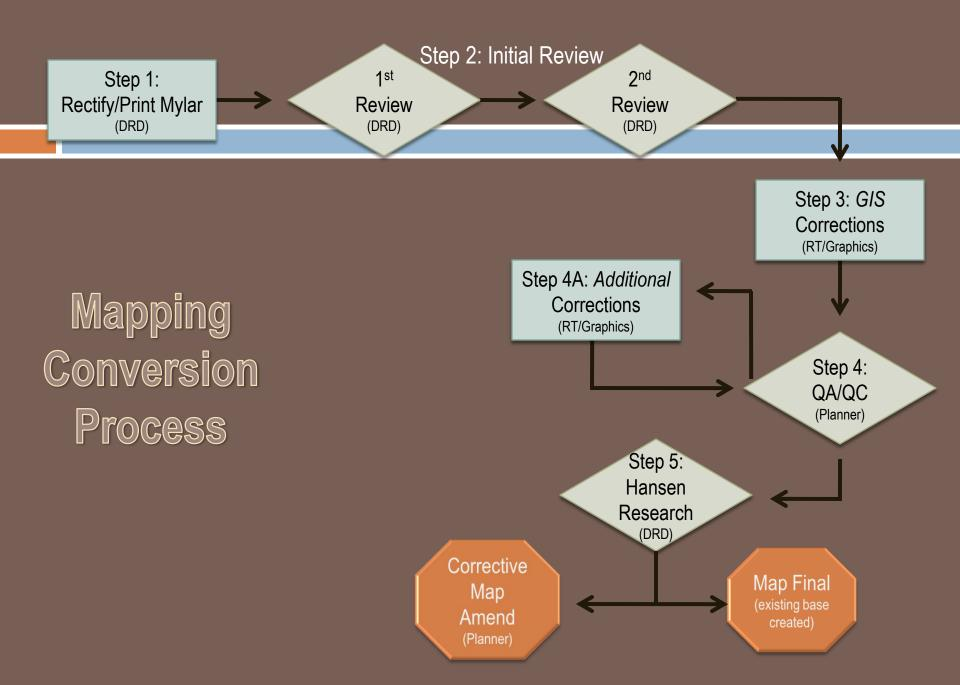


$\Box G$ IS will provide for better efficiency



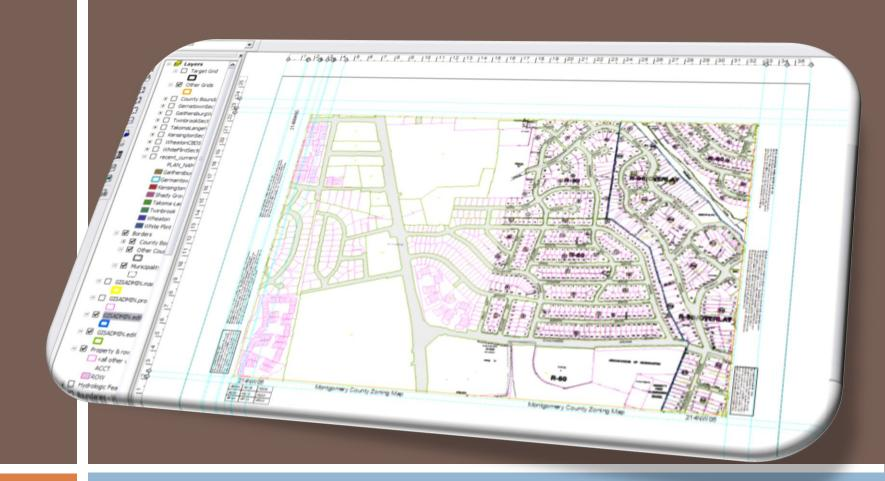


Project Status Report, September 2009



S 0 U +--S × U Ζ

Create a catalog of any corrective amendments: Mapping errors Right-of-Way Withholdings Master Plan Symbology Change Go through map amendment process Adopt GIS as "official" source



Questions?

Renee.Miller@montgomeryplanning.org

301.495.4723