MVMatters: Community Workshop Series Meeting #2: Residential Zones





Please silence cellphones





Meeting Schedule

Jan 12- residential rezoning (areas not changing)

Jan 26- Follow-up of Jan 12 + Commercial Center Discussion

Feb 9- MV Open Spaces

Golf Course (Monument Site), Refinement of the Montgomery Village Overlay Zone

Feb ?? Additional dates as needed TBD

March/April ??? Preliminary Recommendations



MVMatters: Meeting Format

- Staff presentation
 - (Question Cards)
- Break-out groups to discuss potential residential zoning options
- Reconvene to summarize group discussions and review questions that were raised



MVMatters: Presentation Outline

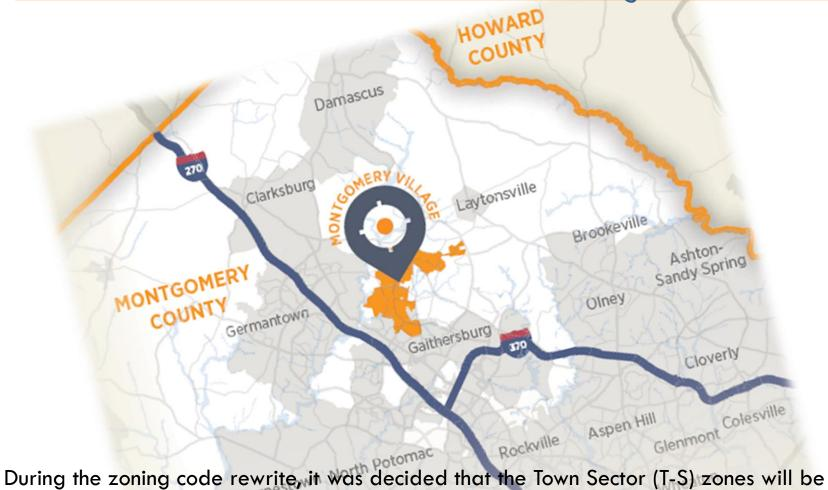
- Why we are here (master plan work program)
- How we got here (history of Montgomery Village)
- Where we are going (schedule of MVPlan)
- Why it Matters
- Zoning Explained
- Potential Residential Zones
- Breakout Groups
- Report Out/Question & Answers
- Contact Information/Website







MVMatters: Why We are Here



During the zoning code rewrite, it was decided that the Town Sector (T-S) zones will be replaced in its entirety through this master plan update.

Travilah

Tonight is for those residential communities that are not anticipated to change through this process, but needs a "new" zone.





MVMatters: How We Got Here

- 1965 Council approved a local map amendment, creating the Montgomery Village Land Use Plan
- 1971 Gaithersburg Vicinity Master Plan
 - Contained minimal background on the Village
- 1970s 1990s building of Montgomery Village continues
- 1985 Gaithersburg Vicinity Master Plan
 - Maintained most of the 1971 Plan recommendations
 - Limited references to the Village, with the exception of potential school sites and open space
- Mid-2000s Gaithersburg Master Plan update (that became the Great Seneca Science Corridor Master Plan) originally included the Village, but area was too large and issues too diverse; geography was divided east and west of I-270.





MVMatters: How we Got Here

2011 Vision 2030 adopted by MVF, identifies 4 key potential redevelopment sites.

2013 Monument Realty purchased the golf course and held community charrettes regarding its redevelopment.

2014

April County Council added the Montgomery Village Master Plan to Planning Department's work program.

October 1 Kick-off community meeting to discuss issues facing Montgomery Village.

December 8 Community meeting on Scope of WorkDecember 11 Planning Board approves Scope of Work

2015

Jan. 12 & 26, Feb. 9 Community Meetings on potential zoning and redevelopment opportunities to obtain feedback to be considered in staff recommendations.



MVMatters: Where are We Going

Approved Plan Schedule 2015

January-March Ongoing Outreach, Plan Development

April Staff Draft to the Planning Board (tentative)

May Planning Board Public Hearing on Draft Plan (tentative)

June-July Planning Board Worksessions

September Planning Board Draft prepared

October Plan transmitted to Council and Executive

December Council Public Hearing

2016

January-March Council Worksessions

March Approval and Adoption of Master Plan

April-June Sectional Map Amendment (Zoning Process; includes Public Hearing)



MVMatters: Where are We Going

Master Plans address **physical** planning issues: land uses, zoning, urban design, transportation, environment, parks, trails, bikeways

What can a Master Plan do?

- **Engage** the community
- Bring stakeholders together and foster discussion about the future
- Define a community vision
- Encourage cooperation among stakeholders
- Analyze and prepare land use and zoning recommendations
- Analyze and prepare recommendations on transportation infrastructure, environmental assets, community facilities
- Serve as a **guide** when **development** projects are submitted to the Planning Department



MVMatters: Where are We Going

What can't a Master Plan do?

- Ensure redevelopment or reinvestment occurs
- Bring specific retailers/commercial uses to an area
- Require adjacent property owners to consolidate land
- Fund capital improvement projects
- Address roadway operational issues (stop lights, stop signs, etc.)
- Address code enforcement/crime/foreclosures



MVMatters: Why it Matters

"I want [blank] in my Village"

PRESERVE the character of the Village

MAINTAIN the recreation and open spaces

ENCOURAGE reinvestment in commercial centers





MVMatters: Zoning 101

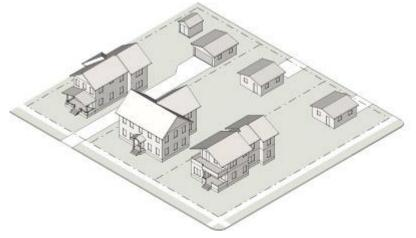
Please click here for "What is Zoning" Video

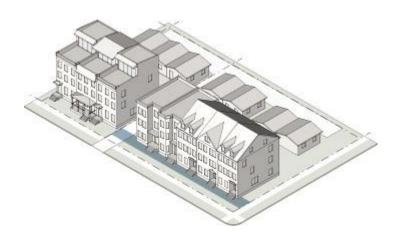


What is **Zoning**?

Montgomery County zoning laws tell property owners:

- How much can be built (how high, how big, how many stories, how much land can be covered)
- 2. How property can be **used** (e.g., residential, office, gas station, daycare, etc.)









How Does **Zoning Work**?

- Places all MoCo land into "zones"
- Defines what can and cannot be built; and
- 3. Defines what kind of **businesses** are **acceptable***.

* Each Zoning classification defines what development is provided "by right." Some uses are allowed only by special permission from the government (e.g., gas stations).







Why do we have **Zoning** and what does it do?

- Protects the look and feel of an area
- Provides specific guidance for the use of land and for future development of land
- Protects and creates adequate recreation/open space and other amenities
- Provides standards for lighting, landscaping
- Protects existing residences and business from incompatible neighbors
- Promotes certain business or industry
- Prevents overcrowding of land or people



What are **Zoning Classifications?**


- Identifies what kinds of uses and development are allowed in a geographic area
- Informs property owners what building types, size, and density* can be built on their property, as well as what uses can be permitted.


*Density is the amount of development within a certain area. Density can be people per acre or floor area ratio (total floor area of buildings on a lot divided by the total square footage of said lot).



What are the purpose of **Zoning Classifications?**

- Keeps buildings of like sizes and use together
- Allows for transition from one kind of use or building type to another









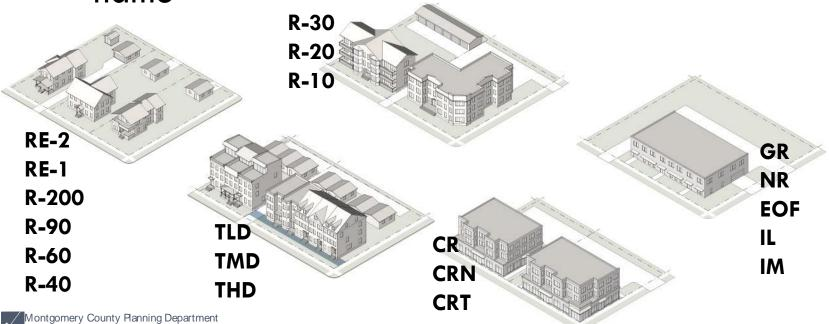
What are the types of **Zoning Classifications** in Montgomery County?

- There are 4 key Zoning Classifications named for their predominate use:
 - Agricultural
 - Residential
 - Commercial/Employment
 - Industrial
- Some zoning classifications are named for their combination of uses and are therefore "mixed use" (e.g., CR, CRT, CRN)



What is in a name of **Zoning Classification**?

- The Zoning Classifications are categorized by their level of density and intensity of use
- They can range from low to medium to high, which is shown by the numbers and letters of the Zone's name







What is the **T-S Zone?**

- It is a **planned unit development** zone, applied by local map amendment. It pre-dated mixed-use zoning (such as the CR, CRN or CRT).
- There is a maximum density of 15 people per acre, which is
 not related to Census calculations (and does not include
 affordable housing).
- Any use is permitted in the T-S Zone, if such use is indicated on the development plan or site plan.
- There are no specific setbacks, heights, or FAR requirements.

Note: A **development plan** is a document that describes in what geographical area a certain general land use is permitted, such as residential, commercial or mixed-use.





Are there **benefits** to rezoning lands designated **T-S Zone?**

- Specifies the uses either permitted by-right or by conditional use without the need to amend a map
- Maintains the intended density of the individual neighborhoods, but can allow targeted redevelopment of underutilized parcels
- Allows more certainty of development patterns



What are the **implications** to the residents when **rezoning** the T-S Zone to another Zone?

- Does not impact MVF Declaration of Covenants,
 Conditions and Restrictions or deed/title, recorded in the land records
- Does not impact MVF authority to collect assessments used for the maintenance of common ownership lands (like pools or trails)
- Does not impact HOAs authority to collect assessments used for the maintenance of common ownership lands (like trails)
- Does not affect property taxes

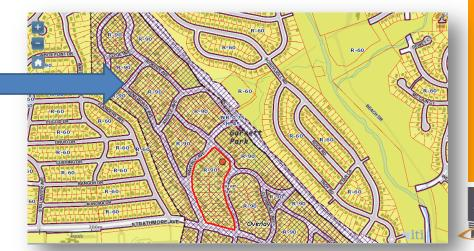




What is an Overlay Zone?

- It is a **Zone** that provides "extra" requirements and standards that are necessary to achieve the planning goals and objectives for development or redevelopment of an area in addition to the underlying zoning district.
- They are created in areas of critical public interest and can provide uniform comprehensive development regulations for an area.

Garrett Park Overlay Zone





Why do we use **Overlay Zones?**

- They address specific development concerns in an area, including transportation, open space, compatibility and land use.
- They provide specific development standards not otherwise found in the traditional zones provided in the code.
- They can require site plan review or architectural review, if not provided in the underlying zone.



How would an **Overlay Zone** work for Montgomery Village?

- It can address specific concerns over setbacks, heights, buildable area if rebuilding after a fire or other act of nature needs to occur (or to build an addition)
- It can address specific uses allowed (or not allowed) in the underlying zone
- It can require architectural review by the Montgomery Village Foundation prior to approval of a building permit



MVMatters: Zoning Translation

What does zoning translation mean?

It means finding the closest related zoning classification that supports the existing development without adding too many "nonconforming*" structures or uses.

Nonconforming means a building/structure or use that was lawful when established (or built) that no longer conforms to the requirements of the zone in which it is located.





How we determined the **residential zoning** classification:

Step 1: Define the **existing use** based on verifying property data, maintained by the Tax Assessor land use code, plus existing zone designation on approved development plan and site visits (as necessary).

Step 2: Find the overall **tract** of land to define "total acreage"

Step 3: Count the number of dwellings

Step 4: Divide the total number of dwellings by total acreage = average density.





MVMatters: Zoning Translation

Example Location — Meadowbrook

Total Acres: 10.82


Total # of Units: 96

Avg Lot Size: 2,601 sf

Avg Density: 8.87

Use: single-family detached

Comparable Zone: TLD







MVMatters: Zoning Translation

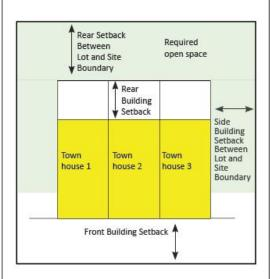
TLD

Townhouse Low Density Zone

The intent of the TLD zone is to provide designated areas of the County for residential purposes at slightly higher densities than the R-90, R-60, and R-40 zones. It is also the intent of the TLD zone to provide a buffer or transition between nonresidential or high-density residential uses and the medium- or low-density Residential zones.

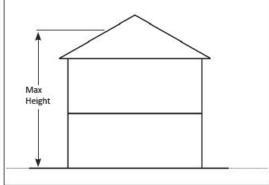


Illustrative Depiction of Standards for Townhouse Building Type



Side Section of Structure (Main Building)

Height is measured from the average grade to the mean height level between eaves and ridge of a gable, hip, mansard, or gambrel roof or to the highest point of roof surface of a flat roof.



Standard Method of Development for Townhouse Building Type

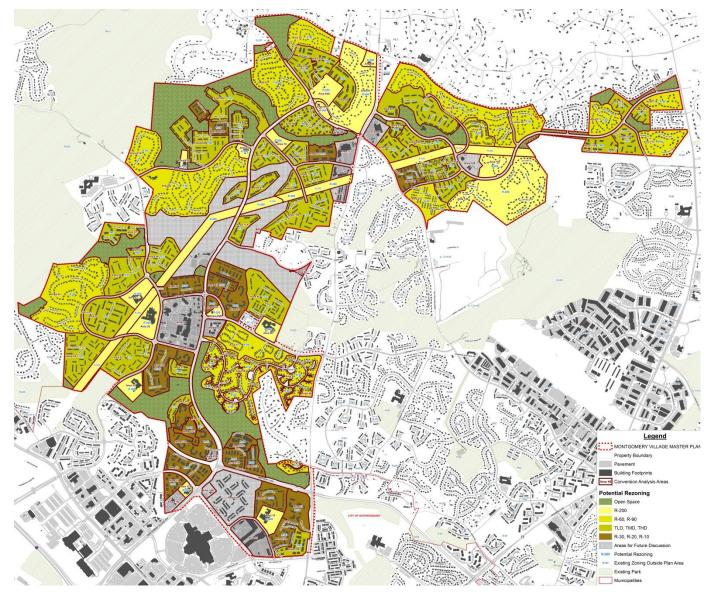
۸.	Site	TLD
Site area per unit (min)		4,800 sf
Density (max) (units/acre)		9.07 u/a
Open space (min) (% of site)		50%
В.	Lot	
_ot a	area (min)	1,600 sf
C.	Placement	
Bulle	ding & Structure Setbacks (mir)
Front setback (public street)		20'
Side street setback		15'
Side setback, end unit		4'
	setback between lot and boundary	8'
Rear	rsetback	20'
	r setback between lot and boundary	20'
Site	Coverage (max)	
struc	oofed buildings and ctures (including accessory ctures)	35%
D.	Height	
Prin	cipal Building (max)	
Ove	rall building height	40'

Standard Method of Development for Detached Accessory Structure

A.	Placement		
Bull	lding & Structure Setbacks (min)	
Front setback, behind front building line		10'	
Side street setback		15'	
Side setback		4'	
Rear setback		O'	
B.	Height		
Deta	ached Accessory Structure (ma	x)	
Overall building height		25'	



MVMatters: Residential Rezoning





MVMatters: Break Out Group



Goals:

- Review proposed residential rezoning
- Discuss pros and cons of proposed zone
- Recommend changes to proposed zones (if any)
- Discuss overlay zone and any recommendations regarding its purpose, uses allowed, or development standards





MVMatters: Report Out








MVMatters: January 26 Preview

Remaining Questions from tonight's meeting Commercial Centers (not identified in Vision 2030) Village Center





Meeting Schedule

Jan 12- residential rezoning (areas not changing)

Jan 26- Follow-up of Jan 12 + Commercial Center Discussion

Feb 9- MV Open Spaces

Golf Course (Monument Site), Refinement of the Montgomery Village Overlay Zone

Feb ?? Additional dates as needed TBD

March/April ??? Preliminary Recommendations



MVMatters: Questions/Preguntas

MVPlan Lead Planner

Renee M. Kamen, AICP: renee.kamen@montgomeryplanning.org; 301.495.4723

MVPlan | Outreach Planner

Michael Bello: michael.bello@montgomeryplanning.org; 301.495.4597 (se habla espanol)

www.montgomeryplanning.org/mvp



MVPlan | Transportation Planner

Aaron Zimmerman: aaron.zimmerman@montgomeryplanning.org; 301.495.4629

MVPlan | Environmental Planner

Steve Findley: steve-findley@montgomeryplanning.org; 301.495.4727

MVPlan | Urban Design/Architect

Luis Estrada Cepero: <u>luis.estrada@montgomeryplanning.org</u>; 301.495.4641

MVPlan | Parks

Dom Quattrocchi: dominic.quattrocchi@montgomeryplanning.org

MVPlan | Demographics & Research

Lisa Tate: lisa.tate@montgomeryplanning.org; 301.650.5623

